

A CENTURY OF SEA FISHERIES IN BELGIUM

Manual for standardization and geographical delineation of historical fishing grounds in Belgian sea fisheries statistics 1929–1999

Ann-Katrien Lescrauwaet, Heidi Debergh, Nathalie De Hauwere, Bart Vanhoorne, Liesbeth Lyssens

Flanders Marine Institute-VLIZ Wandelaarkaai 7 B- 8400 Oostende Belgium www.vliz.be

With the contributions of thesis students Sara Behiels (Hogeschool Gent) and Elisabeth Van Peteghem (Marelac, Universiteit Gent)

Contact adress: annkatrien.lescrauwaet@vliz.be

1. Introduction

Source documents with data on historical sea fisheries landings in Belgium (1929–1999) contain names of the fishing grounds of origin. Identification of these fishing grounds was not always straightforward: fishing areas changed names during the observed reporting period or disappeared (temporarily) from the statistics. These original source documents do not mention geographical co-ordinates for the reported fishing grounds. Therefore, external sources are needed for the geographical delineation of these areas. Standardization is a requirement for the integration of data in an integrated database. This manual explains the stepwise process of this standardization.

The geographical delineation of historical fishing grounds followed three steps:

- In the first step a list was drawn, containing all original names of fishing grounds as reported in sources of Belgian fisheries statistics during the period 1929–1999.
- Particular decision rules were used in the second step to allocate standardized na mes to the list of fishing areas as obtained in step 1.
- In the third step different external sources that contained geographical references
 to, or descriptions of, the fishing grounds were consulted. These sources were
 combined for the final delineation and description of the fishing grounds (see page
 13 for the final map).





2. Stepwise process for standardization and geographical delineation of historical fishing grounds

Step 1 – Listing the fishing grounds as reported in historical sources of Belgian sea fisheries statistics in the period 1929-1999

Historical sources of Belgian sea fisheries statistics (1929-1999) contain a total of 40 different names for fishing grounds of origin (see table 1). Table 2 gives an annual overview of the names of fishing grounds as reported in historical sources. These original names were maintained in the digital MS Excel copies of the scanned original documents. For a description of the historical sources, see http://www.vliz.be/EN/Figures_Policy/Figures_Policy_Belgian_Sea_Fisheries and click "Collection of publications and other sources".

Table 1: List of the names of fishing grounds as reported in historical sources of Belgian sea fisheries statistics in the period 1929 -1999.

gian se	ea fisheries statistics in the period 1929 -1999.	
	Original name of fishing ground	
1	Kustzee	
2	Noordzee-Zuid	
3	Noordzee-Midden	
4	Noordzee-Midden-Oost (Witte Bank)	
5	Noordzee-Midden-Oost	
6	Witte Bank	
7	Noordzee-Midden-West	
8	Noordzee-Noord	
9	Noordzee	
10	IJsland	
11	IJslandzee	
12	Faroe	
13	West-Schotland	
14	Rockall	
15	Moray-Firth	
16	Noordzee - Moray Firth	
17	Fladen	
18	Noordzee - Fladen	
19	Kanaal	
20	Engels Kanaal	
21	Bristol Kanaal	
22	Kanaal van Bristol	
23	Zuid-lerland	
24	West-lerland	
25	Zuid- en West-Ierland	
26	Zuid- en West-Ierland (Mine Head)	
27	Mine-Head	
28	Ierse Zee	
29	Portugal Marokko	
30	Spanje	
31	Portugal Marokko Spanje	
32	Witte Zee	
33	Witte Zee Beeren-eilanden	
34	Beren-eiland	
35	Frankrijk-West	
36	Barentszzee	
37	Labrador	
38	Golf Gascogne	
39	Groenland	
40	Andere gronden	



866₺ × × × Z661 × × × × × × × $\times \times$ 9661 × × \times 966 l \times × × 1884 1883 × × × × × × × 1885 1661 \times × × × \propto × × × \propto $\times \times$ \propto × × × × × × 1880 \times × × \times × × 488a × × × × ×× 1988 × × × × × ×× × Z86↓ × × × × × × ×× 986₺ × × \propto \times 986 l × × × × Table 2: An annual overview of the historical names of fishing grounds as reported in original sources 1929-1999 × × × × × × × 1984 × × × × × 1983 1985 × 1861 × × × ا 1880 × × × × × × \propto 6261 \propto × \propto \sim \sim × × 8261 × × × × ZZ61 × × × 9261 × × 9261 × ₱261 × × × × × × × × 8Z61 $\times \times$ \propto × × × × × × × × × × × × × × × × 746 L × 1261 0261 × × × × × × 6961 × × Χ × 896₺ \times \times × Z96↓ \times × × × × × × 9961 × × × × × ×× × 996 l ⊅961 × × × × €961 7961 × × × × × × × × \propto × × × 1961 × × × × × × × × × 096↓ XX × × 696 l × 896 L 296 L × × × x x 9961 × × × × × × × × × × × × 996 l × × 1984 \propto \propto \propto \propto ×× × 8961 7961 × × × × × × × × × × 1961 × 1920 × \propto × × × 1949 × × × × × × × × 1948 2⊅6↓ 9⊅6↓ × × 1942 1944 1943 1945 1961 1940 × × × 1838 × × × × × × × × 1938 × × × × × × × × 183Y × × × × × 1836 ×× 183¢ × × × × × × × × × × 1833 1835 $\times \times \times$ × × × × × × \times \times × ×× ×х ×× × × × × × × 1881 × × × 1830 1929 Noordzee-Midden-Oost (Witte Bank) Zuid- en West- Ierland Zuid- en West-Ierland (Mine Head) (original sources) Fishing ground Witte Zee Beeren-eilander Portugal Marokko Spanje Noordzee-Midden-West Noordzee - Moray Firth Noordzee-Midden-Oos Noordzee - Fladen Noordzee-Midden Kanaal van Bristo Portugal Marokko Noordzee-Noord West-Schotland Andere gronden Noordzee-Zuid Golf Gascogne Engels Kanaal **Bristol Kanaal** Frankrijk-West West-lerland Barentszzee Zuid-lerland Beren-eiland Moray-Firth Jslandzee Mine-Head Witte Bank Noordzee lerse Zee Labrador Kanaal Usland Rockall Fladen Faroe Witte



Step 2 - Standardizing names of fishing areas

Standardizing names or assignating standardized codes is a requisite for building up an integrated database or time series. In this second step standardized names were chosen for the fishing grounds. These standardized names (column 3 in table 3) were used in the integrated database. Table 4 gives an annual overview of the standardized names and fishing areas that are reported in the integrated database.

Particular decision rules were followed to assignate standardized names to the list original names of fishing areas as in step 1. In the last column of table 3 the decision rule for each fishing area is mentioned:

- A. The name of this fishing area did not change during the reporting period (1929 1999). The original name of the fishing ground was copied (with corrected spelling). The cardinal directions for fishing grounds in the North Sea were included between brackets.
- B. The name of the fishing area changed during the reporting period (1929 1999), but there was no doubt about the geographical location. The most illustrative name was used.
- C. The name of the fishing area changed during the reporting period (1929 1999) and there was doubt about the precise geographical location of the area. The name that refers to a wider geographical area was allocated.

Table 3: List of the names of fishing grounds as reported in historical sources of Belgian sea fisheries statistics (in the period 1929 -1999) with indication of standardized names and decision rules.

	Original name of fishing ground	Standardized name (Dutch)	English name	Decision rule
1	Kustzee	Kustzee	Coastal waters	Α
2	Noordzee-Zuid	Noordzee (zuid)	North Sea (south)	Α
3	Noordzee-Midden	Noordzee (midden)	North Sea (central)	Α
4	Noordzee-Midden-Oost (Witte Bank)	Noordzee (midden-oost)	North Sea (central-east)	С
5	Noordzee-Midden-Oost	Noordzee (midden-oost)	North Sea (central-east)	С
6	Witte Bank	Noordzee (midden-oost)	North Sea (central-east)	С
7	Noordzee-Midden-West		North Sea (central-west)	
8	Noordzee-Noord	Noordzee (noord)	North Sea (north)	A
9	Noordzee	Noordzee	North Sea	Α
10	IJsland	IJslandzee	Iceland Sea	В
11	IJslandzee	IJslandzee	Iceland Sea	В
12	Faroe	Faeröer / Faroe	Faroes	Α
13	West-Schotland	West-Schotland	West Scotland	Α
14	Rockall	Rockall	Rockall	Α
15	Moray-Firth	Moray-Firth	Moray-Firth	В
16	Noordzee - Moray Firth	Moray-Firth	Moray-Firth	В
17	Fladen	Fladen	Fladen	В
18	Noordzee - Fladen	Fladen	Fladen	В
19	Kanaal	Engels Kanaal	English Channel	В
20	Engels Kanaal	Engels Kanaal	English Channel	В
21	Bristol Kanaal	Kanaal van Bristol	Bristol Channel	В



Table 3 (continued): List of the names of fishing grounds as reported in historical sources of Belgian sea fisheries statistics (in the period 1929 -1999) with indication of standardized names and decision rules.

	Original name of fishing ground	Standardized name (Dutch)	English name	Decision rule
22	Kanaal van Bristol	Kanaal van Bristol	Bristol Channel	В
23	Zuid-lerland	Zuid-lerland	South Ireland	Α
24	West-lerland	West-lerland	West Ireland	Α
25	Zuid- en West-Ierland	Zuid- en West-lerland	South- and West Ireland	С
	Zuid- en West-Ierland (Mine Head)	Zuid- en West-Ierland	South- and West Ireland	С
	Mine-Head	Zuid- en West-lerland	South- and West Ireland	С
28	lerse Zee	lerse Zee	Irish Sea	Α
29	Portugal Marokko	Portugal Marokko	Portugal Morocco	Α
30	Spanje	Spanje	Spain	Α
	Portugal Marokko Spanje	Portugal Marokko Spanje		А
32	Witte Zee	Witte Zee	White Sea	Α
33	Witte Zee Beeren-eilanden	Witte Zee - Bereneiland	White Sea-Bear Island	Α
34	Beren-eiland	Bereneiland	Bear Island	Α
35	Frankrijk-West	Frankrijk-West	West France	Α
36	Barentszzee	Barentszzee	Barentsz Sea	Α
37	Labrador	Labrador	Labrador	Α
38	Golf Gascogne	Golf Gascogne	Gulf of Gascogne	Α
39	Groenland	Groenland	Greenland	Α
40	Andere gronden	Andere gronden	Other areas	Α



Table 4: Annual overview of the standardized names of fishing areas as used in the integrated database

A century of sea fisheries in Belgium...

 \times \times \times \times 1868 × × \times × \times \times \times × × × × 7661 × \times \times \times × \times \times × \times × \times 9661 \times \times \times × \times \times × × \times \times \times \times 9661 \times >< \times >< × 1661 \times \times \times \times \times \times \times × \times × 1883 \times \times \times \times \times \times × × × 1665 \times × × × × X × \times × 1661 × \times \times × × × \times × × × × × × × × × 0661 \times \times \times × \times × × × × ХХ \times × × 686 L \times \times \times × × 886 L × × × × × × × × × 7861 \times \times 9861 × × × \times × × × × \times × × × × × × × × × × 9861 \times \times \times × 1884 \times × × × × 1883 \times \times × × \times × × × × × 1985 \times \times \times \times \times \times \times \times 1861 × × \times \times × \times × \times × \times 1880 \times \times × × × × × \times × × 6761 × × × × \times \times × × × × × × × × × × 8761 × × × × × × × × × × × × × × ZZ61 \times × \times × × × 9Z61 × \times × × × 9761 × × \times \times × × \times × ⊅26l \times × \times × × × × × × × × 1973 \times \times \times \times \times \times \times \times × 7761 \times \times \times × \times \times × \times \times \times \times \times 1261 × \times × × × \times 0761 \times \times \times \times \times \times \times \times \times 6961 \times \times \times \times \times \times × × \times 8961 \times \times \times \times × × \times Z961 \times × \times \times \times × × × × × × × × × × × 9961 \times \times × \times × \times × 9961 \times \times × \times \times × × × 196 t \times \times × × × × × × £961 × × \times × × × × × × 7961 1961 × \times \times \times × × \times × \times × × 0961 × × \times × × × × × × × × × \times 6961 \times \times \times \times \times × × × × × × \times \times 8961 \times \times \times × × × × \times × Z961 \times \times × \times \times \times \times × \times 9961 × × \times \times × \times × × × \times × × × × × × × × × × × 9961 × \times × \times × \times \times × × ⊅96l × × × \times × × × × × × 1963 × × × × × × × × × × × 7961 \times \times \times × \times 1961 × × \times × \times × \times 0961 × \times × × × × 6**†**61 × \times \times \times × \times \times \times \times \times 8**†**61 \times \times \times × \times \times × \times 7461 1946 \times \times \times × \times \times \times \times \times × \times × \times × 9761 \times \times \times \times 776L 1843 1942 1961 1840 1838 \times \times × \times \times × $\frac{\widehat{\times}}{\times}$ 1838 × × × × \times \times \times × \times \times × × × × × 1831 × × × × 9861 × × \times × \times \times × × \times × × × \times 9861 × × × \times × × × × × × 1834 \times × × × × × \times × × × × × × × 1833 \times × \times \times \times \times \times \times 1835 × \times \times \times \times \times \times × \times \times 1661 × × \times × × × × × \times × 1830 \times \times × \times \times × × \times × \times 1858 \times × Portugal Marokko Spanje Noordzee (midden-west) (standardized names) Noordzee (midden-oost) Witte Zee - Bereneiland Zuid- en West-lerland Fishing ground Noordzee (midden) Noordzee (noord) Kanaal van Bristol Portugal Marokko Noordzee (zuid) West-Schotland Kanaal Andere gronden Faeröer/Faroe Golf Gascogne Frankrijk-West West-lerland Bereneiland Barentszzee Zuid-lerland Jslandzee Moray-Firth Groenland Noordzee lerse Zee Witte Zee Labrador Kustee Engels Spanje Rockall Fladen



Step 3 - Geographical delineation of fishing grounds (based on standardized names)

For the delineation of the fishing areas (based on standardized names) different sources were consulted:

- Map from a publication on Belgian Sea Fisheries in 1959 by Vanneste and Hovart (1959)¹
- Current map with ICES fishing areas² and map with ICES fishing areas from a publi cation on Belgian sea fisheries in 1982 (Omey, 1982)³
- The VLIZ Marine Gazetteer website.

Source: map from 1959

Vanneste and Hovart (1959) described the location of different fishing grounds. These descriptions were copied in table 5 and the corresponding map, further referred to as 'map 1959', is presented in figure 1. Fishing ground xii (IJsland and Fär-Oer) was not described in this publication.

Table 5: Description and location of different fishing grounds according to Vanneste and Hovart (1959).

Fishing ground	Location
Kustzee (i)	As far as 20 miles from the low-water mark of the east coast of the North Sea, between the line 'Griz Nez-South Foreland' and the parallel of IJmuiden
Noordzee-zuid (ii)	Except the 'Kustzee'. Area between 51°N and 53°30' N, part of the 'Duitse Bocht' included
Noordzee-midden (west) (iii)	Area between 53°30′ N and 57°30′ N, to the west of 3° E. Contains part of the Doggerbank, the 'Gut' and the 'Botney Gut'
Noordzee-midden (oost) (iv)	Area between 53°30' N and 57°30' N and between 3° and 8° E, including the Witte Bank and the largest part of the 'Duitse Bocht'
Noordzee-noord (v)	Area to the north of 57°30' N, from 4° W up to the territorial waters of Norway, with exception of Moray Firth and Fladen
Moray Firth (vi)	Area to the west of the depth contour 50 fathom from Kinnaird Head to 59° N
Fladen (vii)	From the depth contour 50 fathom to 2° E, between 57°30' and 59° N
Engels Kanaal (viii)	From 51° N to the east till the line 'Lands End' - 'Ouessant' to the west
Bristol Kanaal (ix)	East of the line 'Small's' lightship - 'Scilly Islands'
Zuid- en West- lerland en lerse Zee (x)	Between 48° N and 54°30' N
West-Schotland (xi)	Area between 54°30' and 60° N and between 4° and 18° W. Rockall included

- 1) **Vanneste, O.; Hovart, P.** (1959). De Belgische zeevisserij: een ekonomische studie. *Reeks van het West-vlaams Ekonomisch Studiebureau*, 2. Westvlaams Ekonomisch Studiebureau: Brugge, Belgium. 357 pp.
- 2) downloaded from http://ec.europa.eu/fisheries/press corner/pictures/carte ices en.pdf on 01/12/2008
- 3) **Omey, E.** (1982). De zeevisserij: een struktuuranalyse van de Belgische visserij. Westvlaams Ekonomisch Studiebureau (WES): Brugge, Belgium. 256 pp.





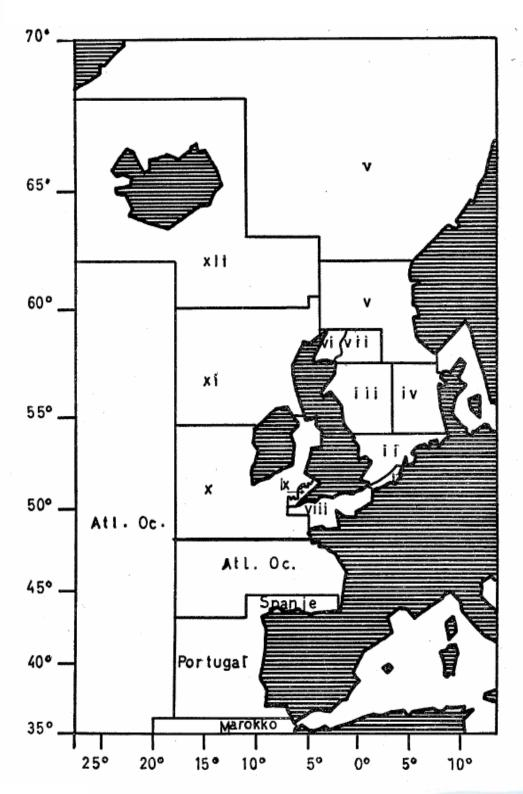


Figure 1: Map with Ithe delineation of the fishing grounds in 1959 according to Vanneste & Hovart (1959).



Source: ICES fishing areas map

Figure 2 is the map with the current delineation of ICES fishing areas.

ICES FISHING AREAS

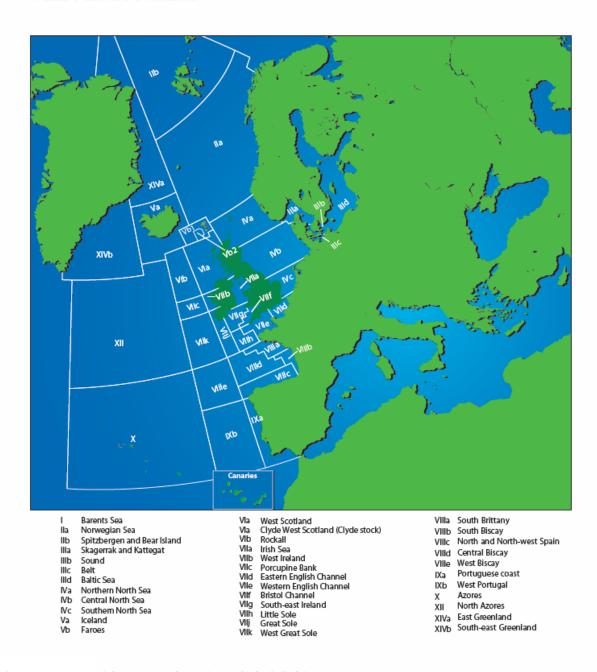


Figure 2: Map with current location of ICES fishing areas

http://ec.europa.eu/fisheries/press corner/pictures/carte ices en.pdf (Downloaded on 01/12/2008)



Omey (1982) published a map with the ICES fishing areas as in 1982 (see figure 3). This map was used for comparison with the present delineation of the ICES fishing areas. This 'older' map contains less detail than the current ICES map, in particular because of the spatial aggregation in areas VII, VIII, IX, although the wider geographical delineations are the same.

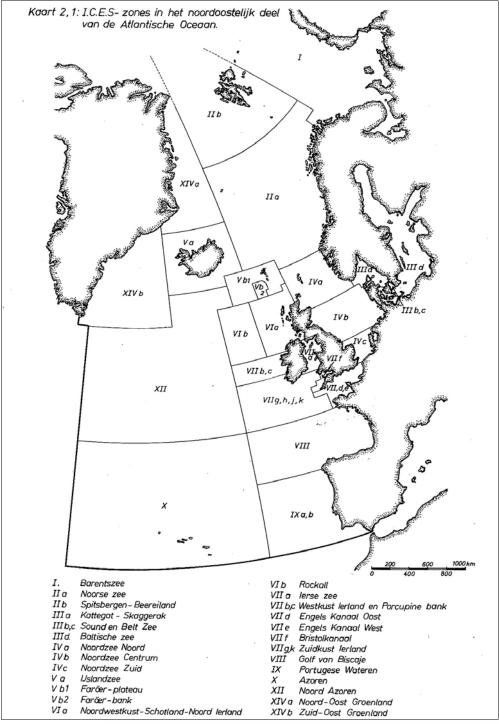


Figure 3: Map with ICES fishing areas in the year 1982 (Omey 1982)

Omey, E. (1982). De zeevisserij: een struktuuranalyse van de Belgische visserij. Westvlaams Ekonomisch Studiebureau (WES): Brugge, Belgium. 256 pp.





Source: VLIZ Marine Gazetteer website

The VLIZ Marine Gazetteer (VLIMAR) website (http://www.vliz.be/vmdcdata/vlimar/index.php) contains an online list of hierarchical geographical names, linked to geographical information and maps. This website was used for allocating coordinates to particular fishing grounds or amending the standardized name of the fishing area (see step 2).

Table 6 describes the final delineation of the fishing grounds based on different sources and interpretation where necessary. Where appropriate, decisions concerning data representation are also included. The result is a map of the historical fishing grounds of Belgian sea fisheries (1929–1999) as included in figures 4 & 5.

Table 6: Sources, interpretation and decisions concerning representation of data for the final delineation of historical fishing grounds of Belgian sea fisheries (1929–1999)

Standardized name of fishing ground	Final delineation of fishing ground	Interpretation - Representation of data
Kustzee	Based on map 1959	None
Noordzee (zuid)	Based on map 1959	None
Noordzee (midden)	Based on map 1959	Combination of Noordzee (midden-oost) and Noordzee (midden-west). In 3 years (1947, 1948, 1949) Noordzee (midden-oost) and Noordzee (midden) occur together in source files: data from Noordzee (midden) are represented as Noordzee (midden-west)
Noordzee (midden- oost)	Based on map 1959	None
Noordzee (midden- west)	Based on map 1959	None
Noordzee (noord)	Based on map 1959	None
Noordzee	Based on map 1959	Noordzee only occurs in 1929 together with Kustzee and Noordzee (zuid). Therefore Noordzee is assumed to be a combination of Noordzee (middenoost), Noordzee (midden-west) and Noordzee (Noord)
IJslandzee	Based on map 1959 (no coordinates mentioned in the publication of Vanneste & Hovart)	None (Faeröer is a separate fishing area)
Faeröer / Faroe	Based on ICES map	None
West-Schotland	Combination of ICES map and map 1959	Assumption: West-Schotland does not contain Rockall because of years where both fishing areas are reported in source files
Rockall	Combination of ICES map and map 1959	None
Moray-Firth	Based on map 1959	None
Fladen	Based on map 1959	None
Engels Kanaal	Combination of ICES map and map 1959	None
Kanaal van Bristol	Combination of ICES map and map 1959	None
West-lerland	Combination of ICES map and map 1959	ICES area VII C: "Porcupine Bank" also belongs to West-Ierland
Zuid- en West- Ierland	Combination of ICES map and map 1959	None



Table 6 continued: Sources, interpretation and decisions concerning representation of data for the final delineation of historical fishing grounds of Belgian sea fisheries (1929–1999)

Zuid-lerland	Combination of ICES map and map 1959	Area Zuid- en West-Ierland minus area West-Ierland
lerse Zee	Combination of ICES map and map 1959	None
Spanje	Op basis van ICES-kaart	In 1 year (1933) Spanje occurs together with Portugal Marokko Spanje. The data are added up and represented as Portu- gal Marokko Spanje
Portugal Marokko Spanje	Based on map 1959	None
Portugal Marokko	Combination of ICES map and map 1959	Area Portugal Marokko Spanje minus area Spanje Portugal Marokko is reported in 1 year (1931), data are represented as Portugal Marokko Spanje
Witte Zee	Based on VLIMAR Min. Lat 63.8033° N Min. Long 31.8588° E Max. Lat 68.6681° N Max. Long 44° 29' 47" E	None
Witte Zee - Bereneiland	Based on VLIMAR and in- terpretation	Combination of area Witte Zee and area Bereneiland
Bereneiland	Based on interpretation	Section drawn around Bereneiland
Frankrijk-West	Based on map 1959	Space to the west of France (designated as "Atl. Oc." on map 1959)
Barentszzee	Based on VLIMAR Min. Lat 63.8036° N Min. Long 15.5° E Max. Lat 82.893° N Max. Long 68.6034° E	None
Labrador	Based on VLIMAR Min. Lat 47.4179° N Min. Long -64.2597° W Max. Lat 60° N Max. Long -43.9022° W	None
Golf Gascogne		e are no data linked to this fishing area
Groenland	Based on ICES map	Combination of ICES areas XIVa and XIVb
Andere gronden	No representation possible	None



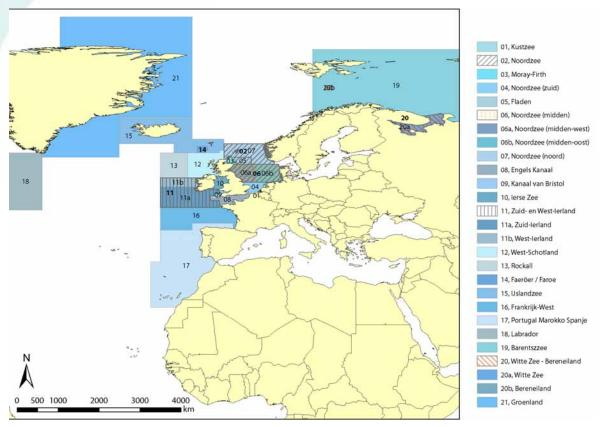


Figure 4: Map of historical fishing grounds of the Belgian sea fisheries (1929–1999).

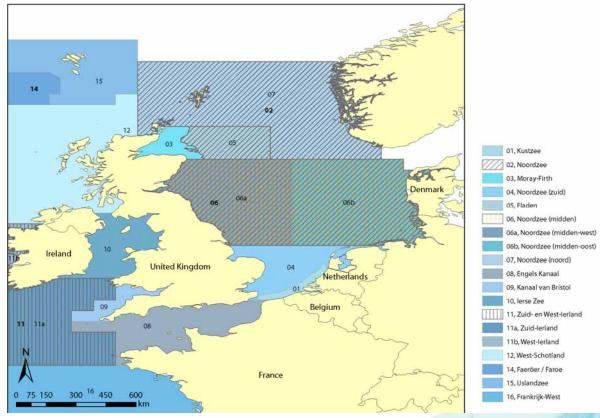


Figure 5: Detail of the map of historical fishing grounds of the Belgian sea fisheries (1929–1999). Maps created by VLIZ and licensed under a 'Creative Commons Attibution-Non-Commercial Share Alike 3.0 License'.







3. Conclusions

The map with standardized historical fishing grounds of the Belgian sea fisheries is necessary for the representation of standardized data on landings by fishing area on a map. Furthermore, this map, based on the local integrated database, has an important added value compared to the ICES fishing areas map. The local dataset with data on landings (and value of landings) contains information on a smaller scale then the data tdeliverd by Belgium to ICES after spatial aggregation of specific fishing areas:

- For ICES area IVc there is a division into Kustzee and Noordzee (zuid).
- For ICES area IVb there is a division into Noordzee (midden-oost) and Noordzee (midden-west).
- For ICES area IVa there is a division into Moray-Firth, Fladen and Noordzee (noord).

How to refer to this document?

VLIZ A Century of Sea Fisheries (2009). Manual for standardization and geographical delineation of historical fishing grounds in Belgian sea fisheries statistics (1929–1999). VLIZ Information Sheets, 121. Vlaams Instituut voor de Zee (VLIZ): Oostende, Belgium. 14pp. Online availe at http://www.vliz.be/NL/Zeecijfers/Zeecijfers_Belgische_Zeevisserij

